International Journal of Fuzzy Logic and Intelligent Systems Vol. 14, No. 2, June 2014, pp. 130-135 http://dx.doi.org/10.5391/IJFIS.2014.14.2.130

# Development of a System for Transmitting a Navigator's Intention for Safe Navigation

#### **Taeho Hong**

Korea Advanced Institute for Maritime Safety & Technology, Mokpo National Maritime University, Mokpo, Korea

]jfis

#### Abstract

For the past three decades, ship-to-ship collision accidents have steadily increased on the coast of South Korea by about 20% annually. Marine accidents have become more likely and more devastating in areas with increasing marine traffic and rising numbers of high-speed ships. Over 30% of the marine accidents in South Korea are concentrated in spring, since Korea's coast is often covered in dense fog at this time of the year. Fog is generated when a large temperature range exists within a day, and this daily temperature range has increased due to abnormal weather conditions. This research proposed a system for transmitting a navigator's intention utilizing electronic methods. A navigator's intention was expressed on the electronic navigation chart for easier understanding of the surrounding situation, and the effectiveness of the system was verified through practical tests.

**Keywords:** Maritime safety, Navigator's intention, Automatic identification system, Safe navigation

#### 1. Introduction

For the past three decades, ship-to-ship collision accidents have steadily increased on the coast of South Korea by about 20% annually [1, 2]. Marine accidents have become more likely and more devastating in areas with increasing marine traffic and rising numbers of high-speed ships.

On December 14, 2011 at around 5 AM, OO Confidence, leaving the Gwangyang Port for Busan, collided with OO Carrier, heading for Samcheonpo in adjacent seas of Namhae-gun. The duty officer of OO Confidence recognized the OO Carrier through a very high frequency (VHF) call just 5 minutes before the collision and only 2 nautical miles away. The duty officer initially tried to cross the other ship's course in front without changing its own course or speed, but at the request of OO Carrier, OO Confidence agreed to pass through the rear course, since the closest point of approaching was too close. However, the duty officer failed to veer to the changed path fast enough, as he did not properly understand the situation at that time. Instead of veering enough to the right, he turned the ship only slightly to the right. If he needed more time, he should have used the engine to slow the ship down, but he failed to do so. The duty officer of OO Carrier also did not monitor OO Confidence closely after the contact and failed to take a cooperative action for collision avoidance, which ultimately contributed to the collision [3-5]. This case highlights the important of taking preventive action in advance that is based on thorough lookout and precise judgment of the situation (Figure 1).

Received: Jun. 3, 2014 Revised : Jun. 24, 2014 Accepted: Jun. 24, 2014

Correspondence to: Taeho Hong (ds1pnp@mmu.ac.kr) ©The Korean Institute of Intelligent Systems

©This is an Open Access article distributed under the terms of the Creative Commons Attribution Non-Commercial License (http://creativecommons.org/licenses/ by-nc/3.0/) which permits unrestricted noncommercial use, distribution, and reproduction in any medium, provided the original work is properly cited.



Figure 1. Collision OO Confidence and OO Carrier [2].

In addition, the Korean coast is often covered by thick fog in spring when over 30% of the country's marine accidents are concentrated. Fog is generated when a large daily temperature range exists within a day, and this daily temperature range has increased each year due to weather abnormalities [6].

In this situation, safe navigation would be greatly enhanced if ships had means to exchange a navigator's intention in emergency conditions.

Conventional means to communicate a navigator's intention includes whistle signals, flash signals, and VHF communication. Whistle signals are an effective means of communication under restricted visibility and are capable of delivering a message based on the predetermined meaning of short and long sound arrangements. However, the direction of the sound should be determined by the duty officer. The distance from another ship is hard to gauge. When there are multiple ships around, it is difficult to determine which one sent the signal. Flash signals are an effective means of communication especially at night in a shared visibility situation. They can deliver a message through the arrangement of flashes [7-9]. However, with restricted visibility, communication would be difficult. VHF communication is effective regardless of visibility or weather conditions. However, it still has communication difficulties such as a language gap where, for example, a message sender wishes to communicate but is not properly answered or encounters hesitation to respond.

Another study on a navigator's intention to communicate investigated a cooperative navigation support system. Here, the navigational intention exchange support system (NIESS) was installed in a radar to exchange a navigator's intention via

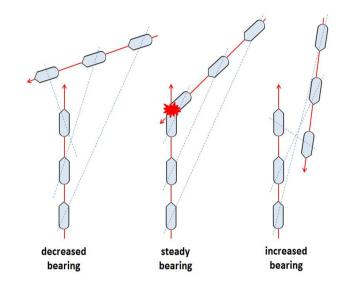


Figure 2. Collision risk by change of bearing.

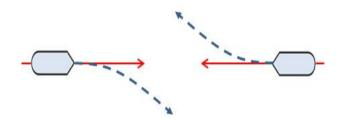


Figure 3. Required action in head on encounter situation.

ultrashort wireless communication [10]. However, since it only marked indications on the radar screen, targets outside the radar were impossible to observe.

In this study, we designed and built a system for transmitting a navigator's intention; the system is capable of communicating a navigator's intention in any situation and provides a general picture of the surrounding situation at the same time. We also tested the effectiveness of the system.

#### 2. Navigator's Intention

For safe navigation, a ship needs to identify its distance to other ships. To estimate collision risk, the duty officer should be able to identify another ship's distance, bearing, and any increase, decrease, or steady in the other ship's bearing (Figure 2).

When ships with collision risk encounter each other head on, each should veer to the right to pass each other at portside (Figure 3).

In the situation shown in Figure 4, one ship to steer to the

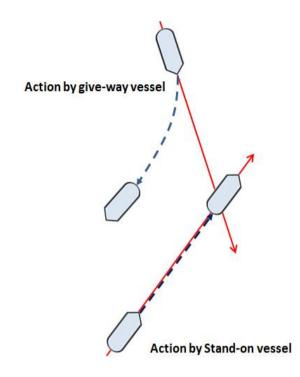


Figure 4. Actions by give-way and stand-on vessels.

right to avoid the other's path and the other ship should steer to the left to maintain a constant course and speed. The former is called a give-way-vessel, and the latter, a stand-on-vessel. If the movement by the give-way-vessel alone is deemed insufficient to avoid collision, the best possible cooperative action should be taken.

According to established navigation techniques, action to avoid collision, during normal conditions, should be taken proactively in a sufficient amount of time and to a maximum extent [7].

As such, a navigator's intention can be defined as an intention to steer toward a contain direction when collision risk exists. It would be most important in this situation for the involved duty officer make a judgment and decision in sufficient time with full active commitment.

#### 3. System Design

The automatic identification system (AIS) was utilized to deliver a navigator's intention. The AIS transmits binary messages to deliver navigation information. The number 6 message can be used for communication with a specific ship and the number 8 message can be used for announcements, for example [7].

The navigators intention transmitting system (NITS)) was

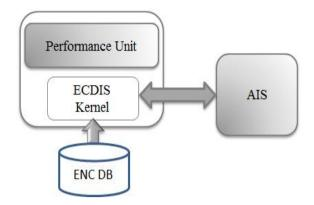


Figure 5. Framework of navigators intention transmitting system. ECDIS, electronic chart display and information system; AIS, automatic identification system; ENC DB, electronic navigation chart database.

constructed as shown in Figure 5. The performance unit was based on the electronic chart display and information system (ECDIS) Kernel and was capable of exchanging input on the navigator's intention via the AIS. The ECDIS Kernel could display by loading the electronic navigation chart from the electronic navigation chart database (ENC DB).

A navigator's intention information was generated by the performance unit in two different methods. The first method automatically loaded the coordinates (latitude and longitude) of the two next waypoints in the recognized course (Figure 6), and connected them with the current position to form a navigator's intention packet.

The second method clicked two random coordinates on the electronic navigation chart (Figure 7), to connect them to the current position and formed a navigator's intention packet.

#### 4. System Building and Ship Test

The NITS test environment is presented in Figure 8. It was built in the training ships Saenuri of Mokpo National Maritime University and Hanbada of Korea Maritime University. The test terminal could transmit a navigator's intention information through the interface between AIS and RS422.

On April 15, 2014, a joint international e-Navigation test was performed on the south coast of Korea and the navigator's intention to transmit information was tested in parallel. At that point of time, both ship's courses were as shown in Figure 9. Saenuri left Mokpo towards the east, and Hanbada left Busan towards the west so that they encountered each other in the sea nearby Geomun Island.

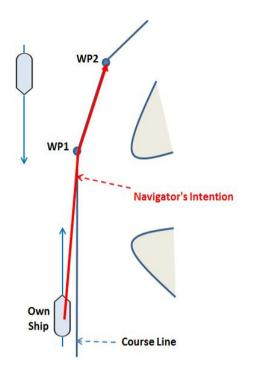


Figure 6. Created navigator's intention (method 1).

Figures 10 and 11 displays Saenuri's navigator's intention transmission screen. Figure 10 is the navigator's intention transmission screen based on the ship's own position and two waypoints in front (mothod 1). Figure 11 is a screen based on the ship's own position and two randomly-selected coordinates (method 2). Figure 12 is Hanbada's navigator's intention receipt screen.

### 5. Conclusions

For the past three decades, ship-to-ship collision accidents have steadily increased on the coast of South Korea by about 20% annually. Marine accidents have become more likely and more devastating in areas with increasing marine traffic and rising numbers of high-speed ships. Over 30% of the marine accidents in the country are concentrated in spring when Korea's coast is often covered in dense fog. Fog is generated when large temperature range exists within a day, and this daily temperature range has increased due to abnormal weather conditions.

This research has proposed a system for transmitting a navigator's intention by utilizing electronic methods. A navigator's intention was expressed on the electronic navigation chart to facilitate understanding of the surrounding situation and the effectiveness of the system was verified through testing on actual ships.

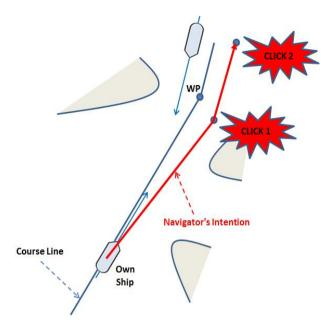


Figure 7. Created navigator's intention (method 2).

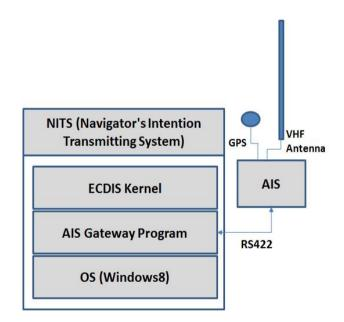


Figure 8. Configuration of navigators intention transmitting system (NTIS) test terminal. ECDIS, electronic chart display and information system; AIS, automatic identification system

Continued ship testing will be necessary to further improve the system.

#### **Conflict of Interest**

No potential conflict of interest relevant to this article was reported.

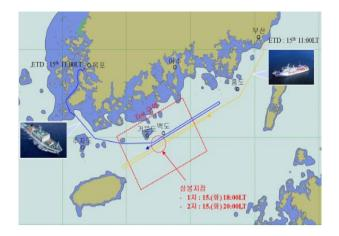


Figure 9. Test area and ship's route.

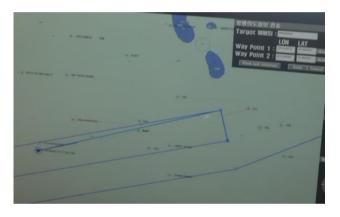


Figure 10. Display of navigator's intention transmitting on T/S Saenuri (method 1).




Figure 11. Display of navigator's intention transmitting on T/S Saenuri (method 2).



Figure 12. Display of received navigator's intention on T/S Hanbada.

# Acknowledgements

This research was a part of the project titled "Development of the Intelligent Technology for Marine Accident Protection & Salvage," funded by the Ministry of Oceans and Fisheries, Korea.

## References

- [1] Korea Maritime Safety Tribunal, "Statics of marine accident (2009-2013)," Available http://www.kmst.go.kr
- [2] E. K. Kim, N. K. Im, S. H. Han, and J. S. Jeong, "A study on development of visual navigational aids to improve maritime situation awareness," *Journal of Korean Institute of Intelligent Systems*, vol. 22, no. 3, pp. 379-385, 2012. http://dx.doi.org/10.5391/JKIIS.2012.22.3.379
- [3] Korea Maritime Safety Tribunal, "Marine accident written verdict (2012-2015)," Available http://www.kmst.go.kr
- [4] C. H. Jung, T. K. Nam, and J. S. Jeong, "A study on the improvement of salvage procedures through the collision accident of ships," *Journal of Korean Navigation and Port Research*, vol. 36, no. 10, pp. 851-856, Dec. 2012. http://dx.doi.org/10.5394/KINPR.2012.36.10.851
- [5] J. S. Jeong, K. I. Kim, and G. K. Park "A quantitative collision probability analysis in port waterway," *Journal of Korean Institute of Intelligent Systems*, vol. 22, no. 3, pp. 373-378, 2012. http://dx.doi.org/10.5391/JKIIS.2012. 22.3.373

- [6] Korea Meterological Administration, *Annual Climatological Report*, 1992-2012.
- [7] International Maritime Organization, *COLREGS: International Regulations for Preventing Collisions at Sea*, 1972.
- [8] B. T. Moon, Y. H. Ryu, and G. J. Joe, "Study on soft-ware architecture for intelligent vessel navigation analysis," *Journal of Korean Institute of Intelligent Systems*, vol. 22, no. 5, pp. 583-589, 2012. http://dx.doi.org/10.5391/JKIIS.2012.22.5.583
- [9] Y. K. Kim, and G. K. Park, "A study on data fusion of ARPA/AIS using euclidean distance," *Journal of Korean Institute of Intelligent Systems*, vol. 21, no. 6, pp.775-780, 2011. http://dx.doi.org/10.5391/JKIIS.2011.21.6.775
- [10] M. Minami, Y. Niwa, J. Fukuto, M. Numano, and C. Nishizaki, "Development of navigational intention exchange support system," *National Maritime Research Institute Paper*, vol. 10, no. 2, pp. 185-191, Sep. 2010.

[11] D. H. Yu, "Design of regional function message of AIS for Hangul test messaging," *Journal of Institute of Signal Processing and System*, vol. 14, no. 2, pp. 77-81, 2013.



**Taeho Hong** is a senior research scientist of KAIMST of Mokpo National Maritime University in Korea. He received BS degree in Nautical Science from Mokpo National Maritime University in 1999.

He worked as a Deck Officer at Hyundai Merchant Marine CO.,LTD from 1999 to 2002. He completed course for doctor program of Information Science and Electrical Engineering from Kyushu University in Japan in 2012. He research focus includes maritime safety, intelligent navigation system, marine robot, electronic navigation Chart, Aids to navigation. E-mail: ds1pnp@mmu.ac.kr